









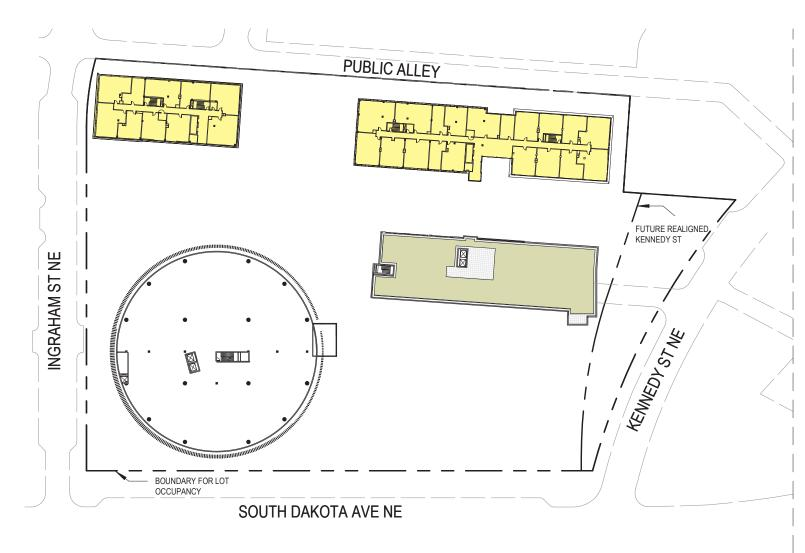


TRAFFIC CONSULTANT

## SUPPLEMENTAL SUBMISSION

- 1 LOT OCCUPANCY AND FAR SUMMARY
- 2 LOT OCCUPANCY COMBINED
- 3 LOT OCCUPANCY COMMERCIAL
- 4 LOT OCCUPANCY RESIDENTIAL
- 5 REAR YARD CONFIGURATION
- 6 VIEW 4TH STREET LOOKING TOWARDS KENNEDY
- 7 VIEW CORNER OF 4TH STREET AND INGRAHAM
- 8 VIEW 4TH STREET LOOKING TOWARDS INGRAHAM
- 9 RESIDENTIAL UNIT DISTRIBUTION DIAGRAMS
- 10 DETAIL D.1 BUILDING MATERIALS: KENNEDY WEST
- 11 DETAIL F.1 4TH STREET EAST TOWER AT KENNEDY
- 12 DETAIL G.1 BUILDING MATERIALS: 4TH STREET WEST AT INGRAHAM
- 13 DETAIL H.1 BUILDING MATERIALS: 4TH STREET WEST CENTER TOWER
- 14 DETAIL J.1 & J.2 4TH STREET WEST AT KENNEDY
- 15 DETAIL K.1 ALLEY ELEVATION AT KENNEDY
- 16 BALCONY STUDY 4TH STREET
- 17 ILLUSTRATIVE STREETSCAPE CURRENT KENNEDY STREET NE ALIGNMENT
- 18 ILLUSTRATIVE STREETSCAPE FUTURE KENNEDY STREET NE ALIGNMENT





## **FULL SITE SEVENTH FLOOR PLAN**

FAR LEGEND



WEST BUILDING - ADJUSTED 7TH FLOOR FAR					
Use Zoning	GFA				
RESIDENTIAL	26,736 SF				
	26,736 SF				

## **FAR SUMMARY**

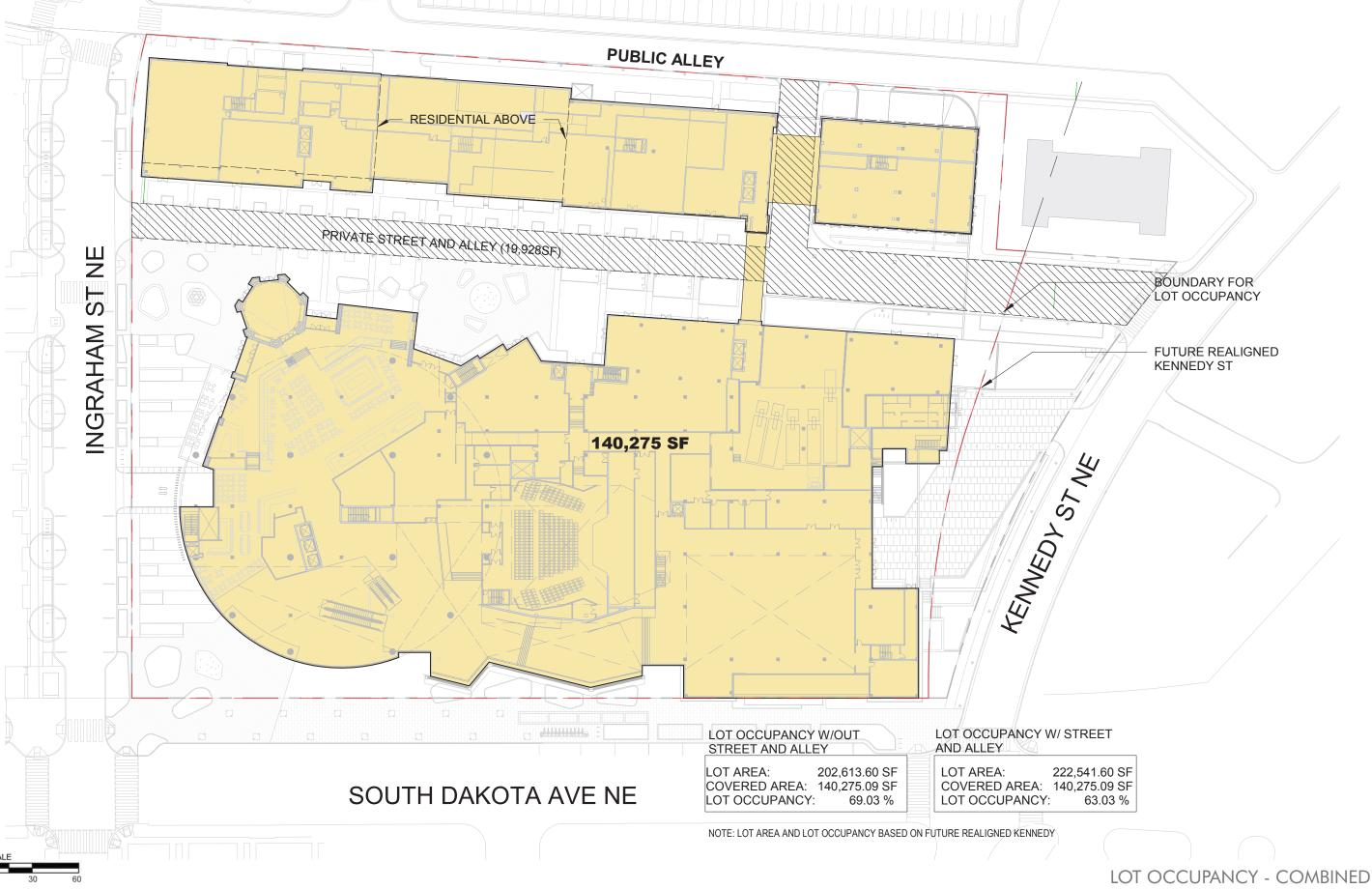
Use Zoning	GSF	GFA (Adjusted FAR)	*FAR(full lot)	**FAR excluding right of way	***FAR based on current Kennedy
CHILDREN MUSEUM	29,781 SF	29,781 SF	0.13	0.15	0.14
CULTURAL	89,619 SF	79,503 SF	0.36	0.39	0.37
GROCERY	24,389 SF	8,411 SF	0.04	0.04	0.04
MEOW WOLF	78,073 SF	78,073 SF	0.35	0.39	0.36
PARKING	337,120 SF	45,834 SF	0.21	0.23	0.21
RESIDENTIAL	266,762 SF	266,762 SF	1.20	1.32	1.23
RETAIL	70,525 SF	64,448 SF	0.29	0.32	0.30
Grand total	896,269 SF	572,812 SF	2.57	2.83	2.63

\*LOT AREA LOT AREA BASED ON FUTURE KENNEDY STREET ALIGNMENT, INCLUDING PRIVATE STREETS AND ALLEY: 222,541.60 SF

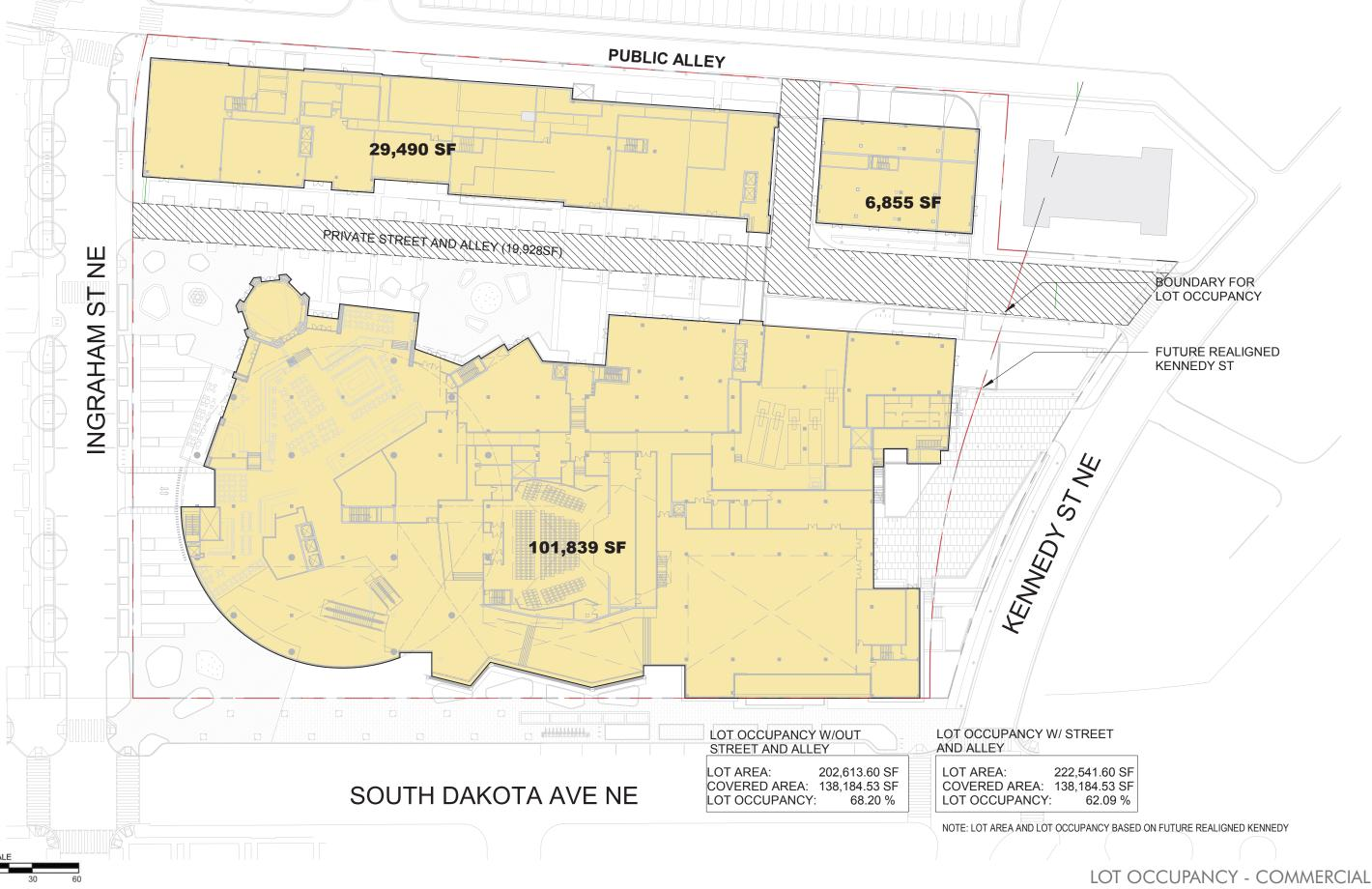
\*\*LOT AREA LOT AREA BASED ON FUTURE KENNEDY STREET ALIGNMENT, EXCLUDING PRIVATE STREETS AND ALLEY: 202,613.6.60 SF

\*\*\*LOT AREA BASED ON CURRENT KENNEDY STREET ALIGNMENT, EXCLUDING PRIVATE STREETS AND ALLEY: 217,655.50 SF

Shafts and atrium spaces, and a portion of the ground floor that is below grade are not counted towards FAR. See GROUND FLOOR FAR CALCULATION for diagram showing perimeter of ground floor considered above grade per B100.2



PERKINS — EASTMAN



PERKINS— EASTMAN

STUDIO SHANGHA

